Connswater Community Greenway Accessibility and Inclusion Engagement Project







Studio idir



Photo collage of Studio idir Reimagining Elderhood Pop-up Workshop and Welcome Space, August 2023

> Director: Dr. Aisling Rusk Architect: Katie Stringer





Photo from an event Niall Shannon delivered with FABB Scotland to explore the access issues experienced by disabled young people on greenways, July 2018.

Director: Niall Shannon

Connswater Community Greenway



- Completed in 2017
- £40 million investment in East Belfast.
- Developed by EastSide Partnership and delivered by Belfast City Council.
- An £11 million flood alleviation scheme to reduce flooding to 1700 properties.

Screenshot of the interactive map on the Eastside Greenways Website of the CCG

Connswater Community Greenway



Photo of people on a bridge in Victoria Park



Photo of adults and children enjoying Dixon Playing fields

- 9km linear park
- 16km of foot and cycle paths
- Serves 23 schools and colleges
- Hubs for education, interpretation points and tourism and heritage trails
- Wildlife corridor from Belfast Lough to the Castlereagh Hills
- C.S. Lewis Square a space for events and activities
- A living landmark for east Belfast and a legacy for future generations

Engagement Intent: Fact Finding

Meeting online with stakeholders
























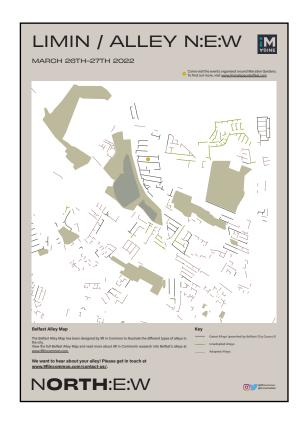
Engagement Intent: Invitation to Workshop


Example posters, invites and flyers






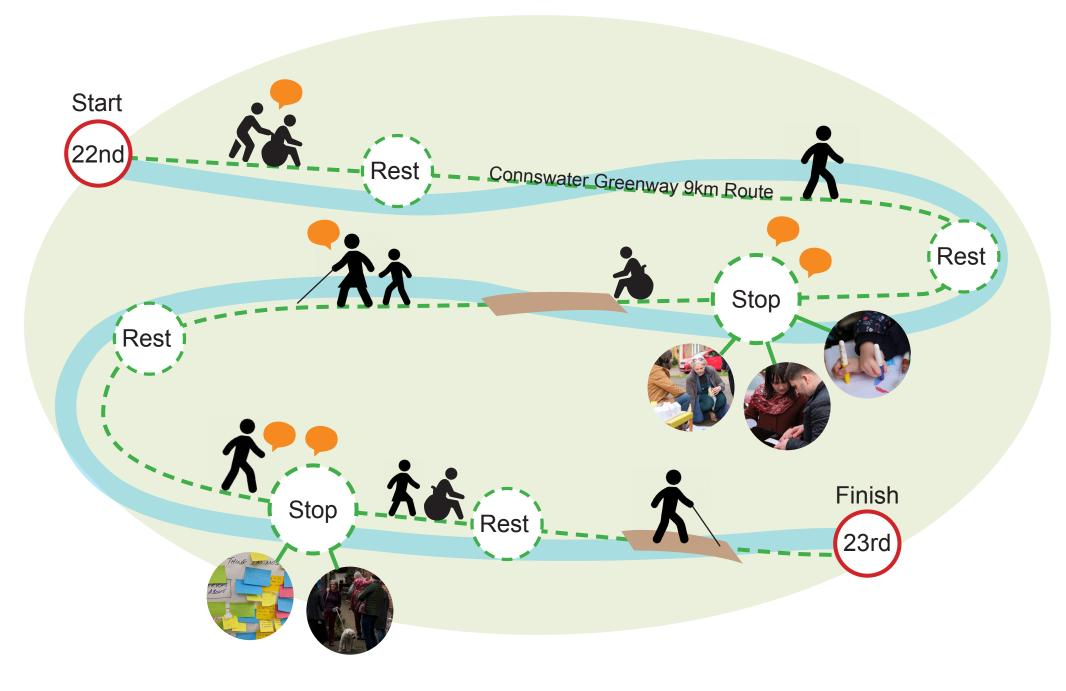








Engagement Intent: March 'Walkshop'



Engagement Intent: Illustrate Ideas

Example illustrations











Engagement Intent: Report

Example reports

